Drain: OVERNAN - HARVE	Y ORANI Desire the 22	
Improvement/Arm:	VILLAGE FARMS-SECTION 7	
Operator: JOH	Date: 5-25-04	
Drain Classification:	Urban/Rural Year Installed: 1987	<u> </u>

GIS Drain Input Checklist

- Pull Source Documents for Scanning
- Digitize & Attribute Tile Drains
- Digitize & Attribute Storm Drains
- Digitize & Attribute SSD
- Digitize & Attribute Open Ditch
- Stamp Plans
- Sum drain lengths & Validate
- Enter Improvements into Posse
- Enter Drain Age into Posse
- Sum drain length for Watershed in Posse
- Check Database entries for errors

- ZB NA Æ 9D

<u>Gasb 34 Footages for Historical Cost</u> <u>Drain Length Log</u>

Size:	Length SVRVKARS RRPDAj	Length (DB Query)	Length Reconcile	Price:	0(
1 p. 4	4			Thee.	Cost:
6"	2905'	2,905'	ø		
124	1,200'	1,200'	ø		
154	633'	633'			
184	362'	362'	ø		
244	187'	187'	ø		
27"	4501	4501	6		
	655'	655'	ø		
	448'	448'	ø	۰.	
42"	1350'	1,350'	ø		······································
		¢n − 1.2			
Sum:	8/90'	8,190'	g		
		•			
					_
					•
		······································			
	······				
	15" 18" 244 27" 30" 36" 42"	15" 633' 18" 362' 244 187' 27" 450' 30" 655' 36" 448' 42" 1,350'	15" 633' 633' 18" 362' 362' 244 187' 187' 27" 450' 450' 30" 655' 655' 36" 448' 448' 42" 1350' 1350' 42" 1350' 1350'	15" 633' 633' 6 18" 362' 362' 4 244 187' 187' 4 27" 450' 450' 6 304 655' 655' 4 36" 448' 448' 4 42" 1350' 1350' 6 1 1350' 1350' 1350'	$\begin{array}{c ccccccccccccccccccccccccccccccccccc$

Drain-Improvement: OVERMAN -HARVEY ORAIN - VILLAGE FARMS - SECTION 7

This copy printed from the Digital Archive of the Hamilton County Surveyor's Office; One Hamilton Co. Square, Ste. 188, Noblesville, In 46060

.

TELEX 27-411 TELEPHONE (317) 267-7751 MERCHANTS NATIONAL BANK & TRUST COMPANY INTERNATIONAL DIVISION One Merchants Plaza, Suite 770 South Indianapolis, Indiana 46255

S.W.I.F.T. ADDRESS — MNBIUS34 CABLE ADDRESS — FRENZEL

STANDBY LETTER OF CREDIT

Irrevocable Letter of Credit No.: 43052

Date: October 30, 1987

BENEFICIARY HAMILTON COUNTY DRAINAGE BOARD AND THE TOWN OF WESTFIELD FOR ACCOUNT OF VILLAGE FARMS WEST 1350 Greyhound Court Carmel, IN 46032

We hereby establish our Irrevocable Letter of Credit in your favor, for the account indicated above, for a sum or sums not exceeding an aggregate amount of US\$67,000.00 Sixty Seven Thousand and 00/100 Dollars

Funds are available by your draft(s) at sight drawn on Merchants National Bank & Trust Company of Indianapolis, Indiana.

Drafts are to be accompanied by:

1. The original of this Letter of Credit No. 43052.

2. Beneficiary's signed statement stating that "Village Farms West has failed to install in William Ranne, County Washington Township, Indiana, storm sewers as required by the Hamilton County Drainage Board and the Town of Westfield."

All drafts drawn under this Letter of Credit are to be endorsed hereon and shall bear the clause: "Drawn under Merchants National Bank & Trust Company of Indianapolis, Indiana Letter of Credit No. (as indicated above)", and must be drawn and presented on or before March 17, 1989.

We hereby agree with you that all drafts drawn under and in compliance with the terms of this Letter of Credit will be duly honored upon proper presentation.

Except as otherwise expressly stated herein, this credit is subject to the Uniform Customs and Practice for Documentary Credits (1983 Revision), International Chamber of Commerce, Publication No. 400.

Very truly yours,

Letter of Credit Specialist

Title

CERTIFICATE OF COMPLETION AND COMPLIANCE

TO: HAMILTON COUNTY SURVEYOR

RE: VILLAGE FARMS SECTION 7

I hereby certify that:

- 1.) I am a Registered Land Surveyor in the State of Indiana,
- 2.) I am familiar with the plans and specifications for the above referenced subdivision,
- 3.) I have personally observed and supervised the completion of the Drainage Facilities for the above referenced subdivision, and
- 4.) To the best of my knowledge, information and belief, the Drainage Facilities within the subdivision has been installed and completed in conformity with all plans and specifications.

Signature: Alle	A. Muhe	"· Date:	April 15, 1992	
Type or Printed Name:	Allan H. Weihe	·····		

Business Address: 10505 N. College Avenue, Indianapolis, Indiana 46280

Telephone:

846-6611

INDIANA REGISTRATION NUMBER

8827



CERTIFICATE OF COMPLETION AND COMPLIANCE

TO: HAMILTON COUNTY SURVEYOR

RE: VILLAGE FARMS SECTION SEVEN

I hereby certify that:

- 1.) I am a Registered Land Surveyor in the State of Indiana,
- 2.) I am familiar with the plans and specifications for the above referenced subdivision,
- 3.) I have personally observed and supervised the completion of the Drainage Facilities for the above referenced subdivision, and
- 4.) To the best of my knowledge, information and belief, the Drainage Facilities within the subdivision has been installed and completed in conformity with all plans and specifications.

il 13, 1990 Signature: Date: • Allan H. Weihe Type or Printed Name:

Business Address: 10505 N. College Avenue, Indianapolis, IN. 46280

Telephone:

SEAL BERT

846-6611

INDIANA REGISTRATION NUMBER

8827

FILED MAY 0 3. 90

OFFICE OF HAMILTON COUPERING PROPERTY

BY an announce .



TO: Hamilton County Drainage Board

RE: Overman-Harvey Drain Village Farms-Section 7-Arm

Attached is the As Builts, Certificate of Completion and Compliance and other information for the Village Farms, Section 7 Arm of the Overman-Harvey Drain. An inspection of the drainage facilities for this section and the facilities have been found to be complete and acceptable.

The	syste	m as	constructed	consists	of the	following:
	6"	SSD	2905£t	27"	RCP	450ft
	12"	RCP	1200ft	30"	RCP	655£t
	15"	$\mathbb{R}C\mathbb{P}$	633£t	36"	RCP	448ft
	18"	RCP	362ft	42"	RCP	1350ft
	24"	RCP	187£t			

The total length of this Section is 8,190 feet.

The system as constructed corresponds to the preliminary system set out in my report dated October 15, 1979. The Board held a hearing in this matter on November 19, 1979, at which time the Board approved all proposed sections from Section 4 through Section 12 for construction.

The subsurface drains shown on the As Builts are those which will be maintained. All are in the road Right-of-Way, except that which serves the rear of Lots 425, 426, and 427. The portion to be maintained is those portions of the main lines which are within R/W or drainage easement. Laterals from the main line shall not be part of the regulated drain.

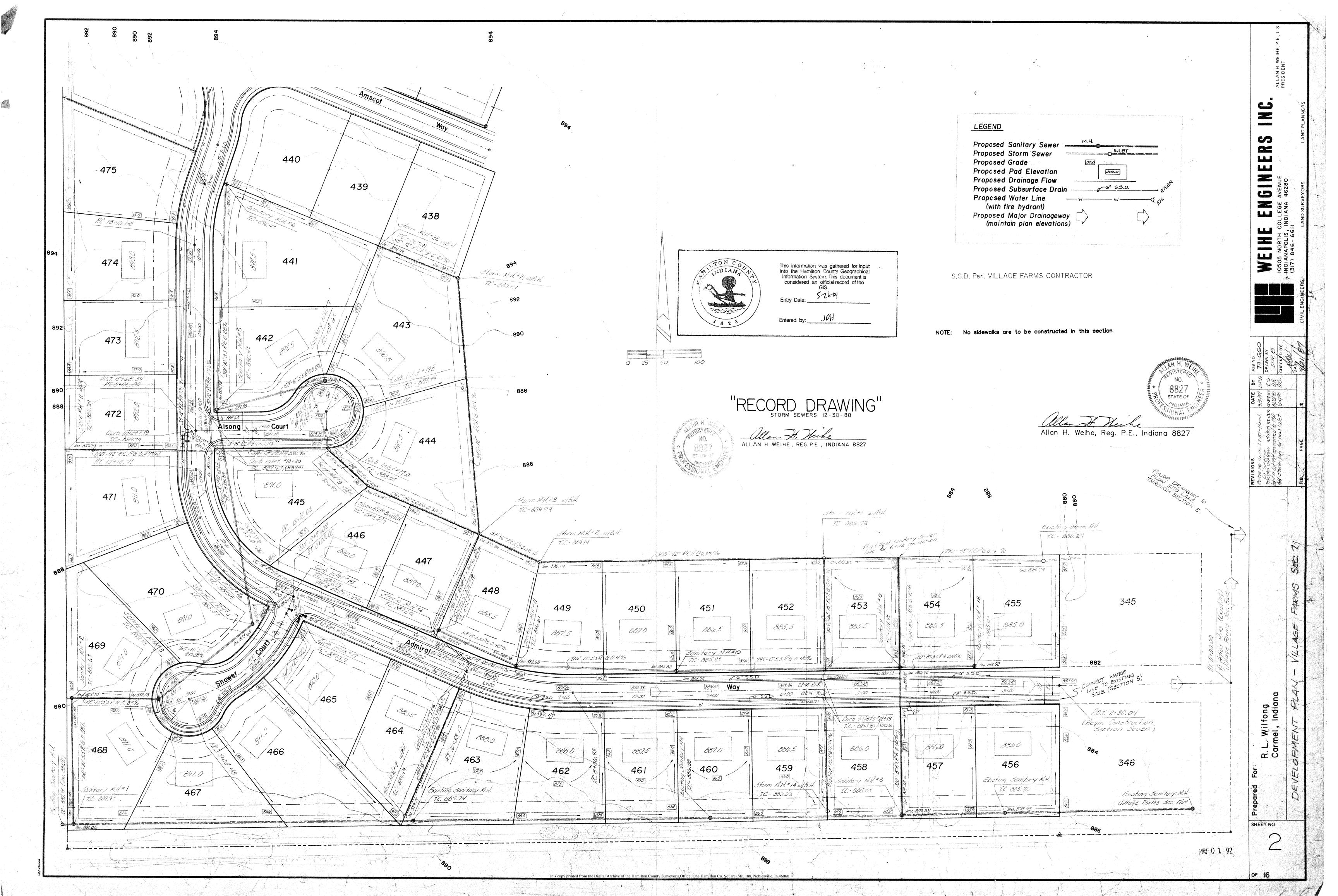
The drainage facilities for this section intercepts two (2) portions of the original John Harvey and Arm #1 of the drain. The John Harvey main drain is intercepted at or near STATION 17+00. Arm #1 of the John Harvey Drain is intercepted at or near STATION 16+00. Both portions of this drain are no longer in operation downstream of these STATIONS, having been relocated as storm sewer in Village Farms in this Section and Section 5.

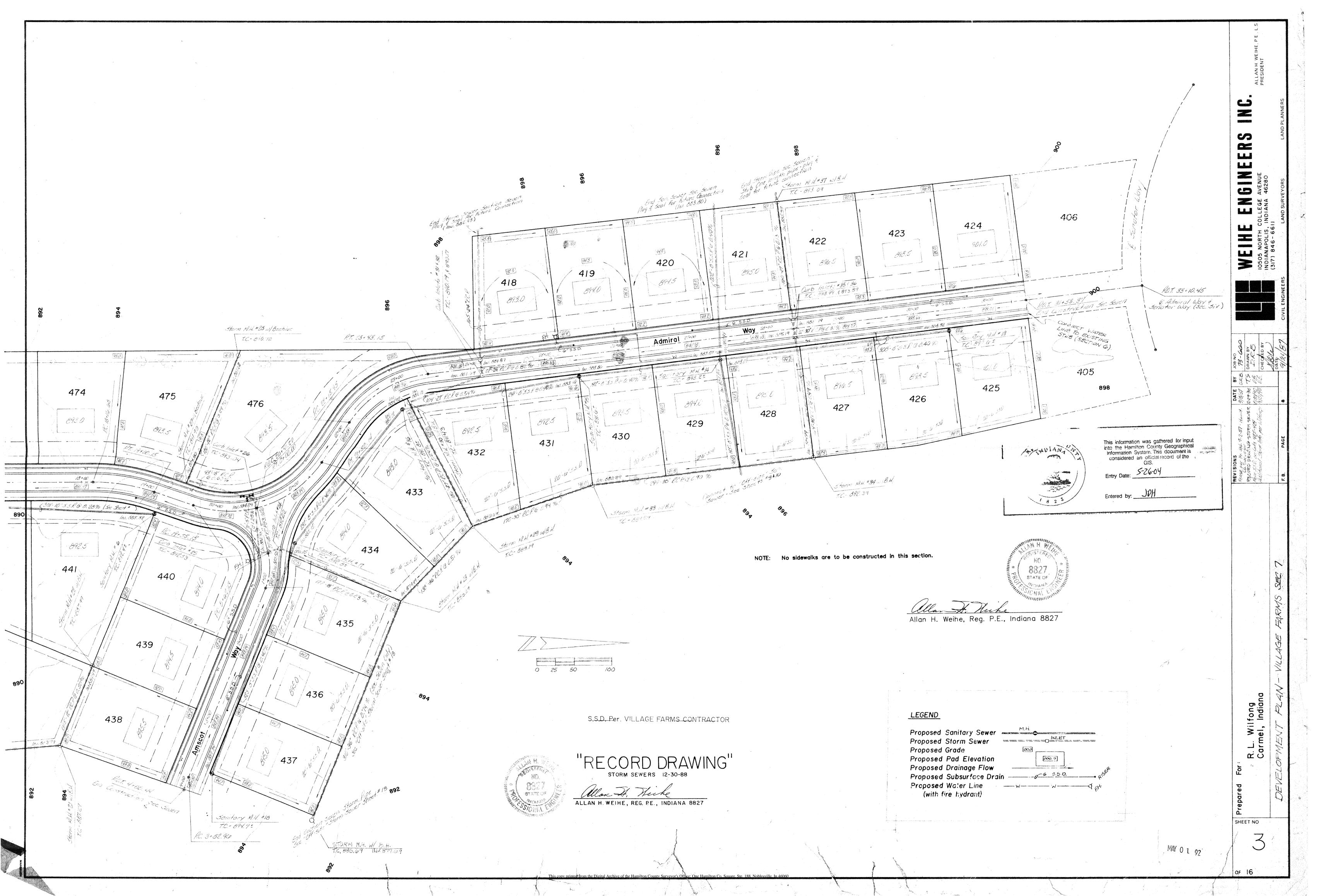
I recommend the Bøard accept the drainage facilities in this section.

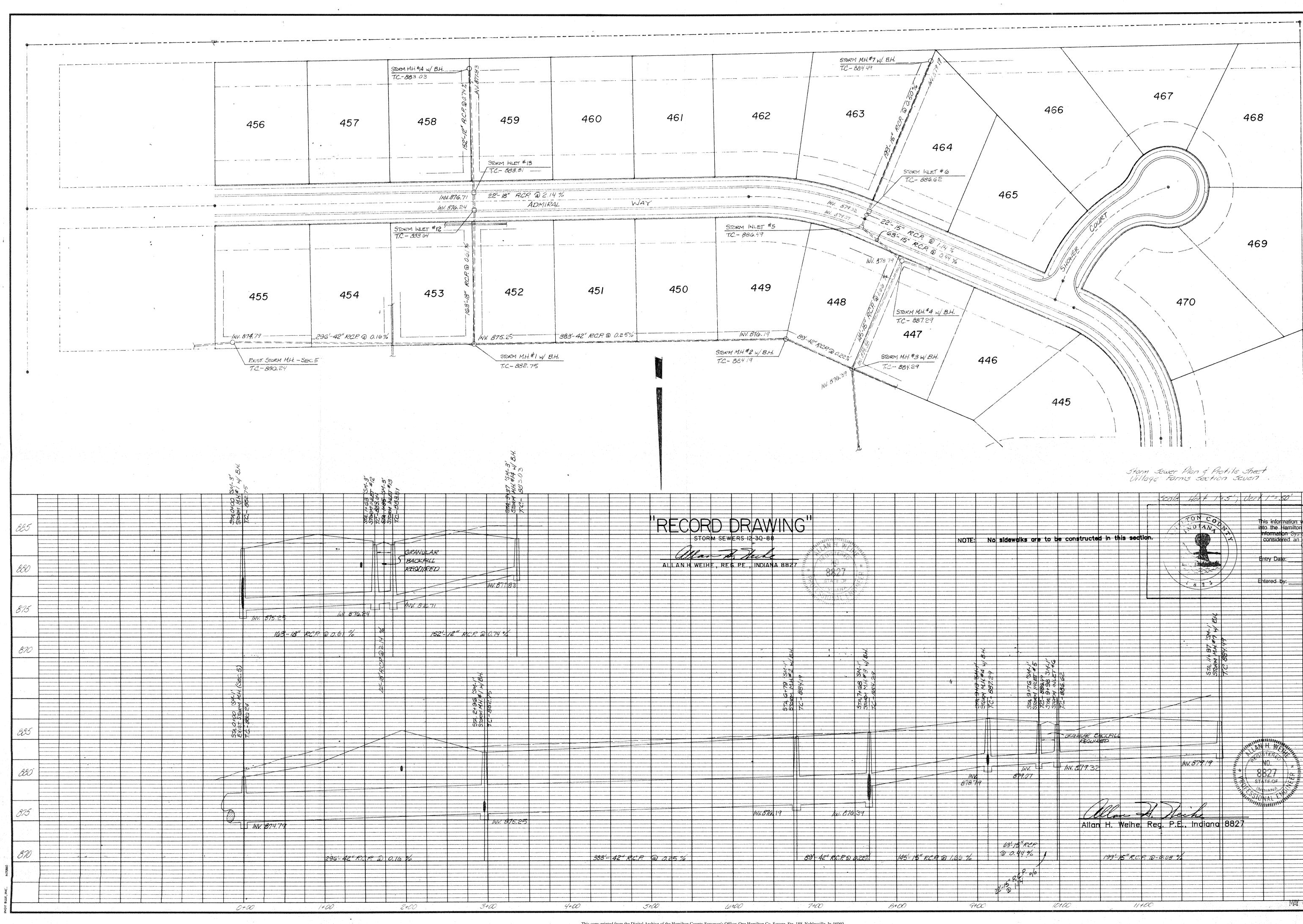
W Kenton C. Ward

Hamilton County Surveyor

KCW/no







STORM MH. #7 W/ B.H. -T.C.- 884.49 463 462 461 460 459 464 STORM INLET #13 T.C.- 883.81 ----STORM INLET * G T.C.- 886.62 22-18" RCP. @ 2.14 % WAY ADMIRAL 221 151 STORM INLET #5 RCD T.C.- 886.49 15% • a a succession of a state water state as a 449 450 451 452 448 STORM MH. # 4 W/ B.H. T.C.- 887.29 447 INV. 816.19 383'-42" R.C.P. @ 0.25% INV. 875.25 89 3-42# P.C.O. A STATE AND A STAT STORM M.H. # 2 W/ B.H. STORM M.H. #1 W/ B.H. STORM M.H. #3 W/ B.H. 446 T.C. - 884.19 T.C.- 882.75 T.C.- 884.29 105 V 10 RECORD DRAWING allan Z. Mich ALLAN H WEIHE, RE& PE , INDIANA 8827 -----_____ 1 13 S# 0 179 179 179 STA 74 68 STORM M.H. 54 A78.79 ------_____ ____ -----WV.876.19 v. 876 39 WV. 875.25 ------····· -----89-42" RC.P.D. Q.283 145-15" RC.A @ 1.06 % 383-42+ RCP @ 0.05%

7+00

4+00

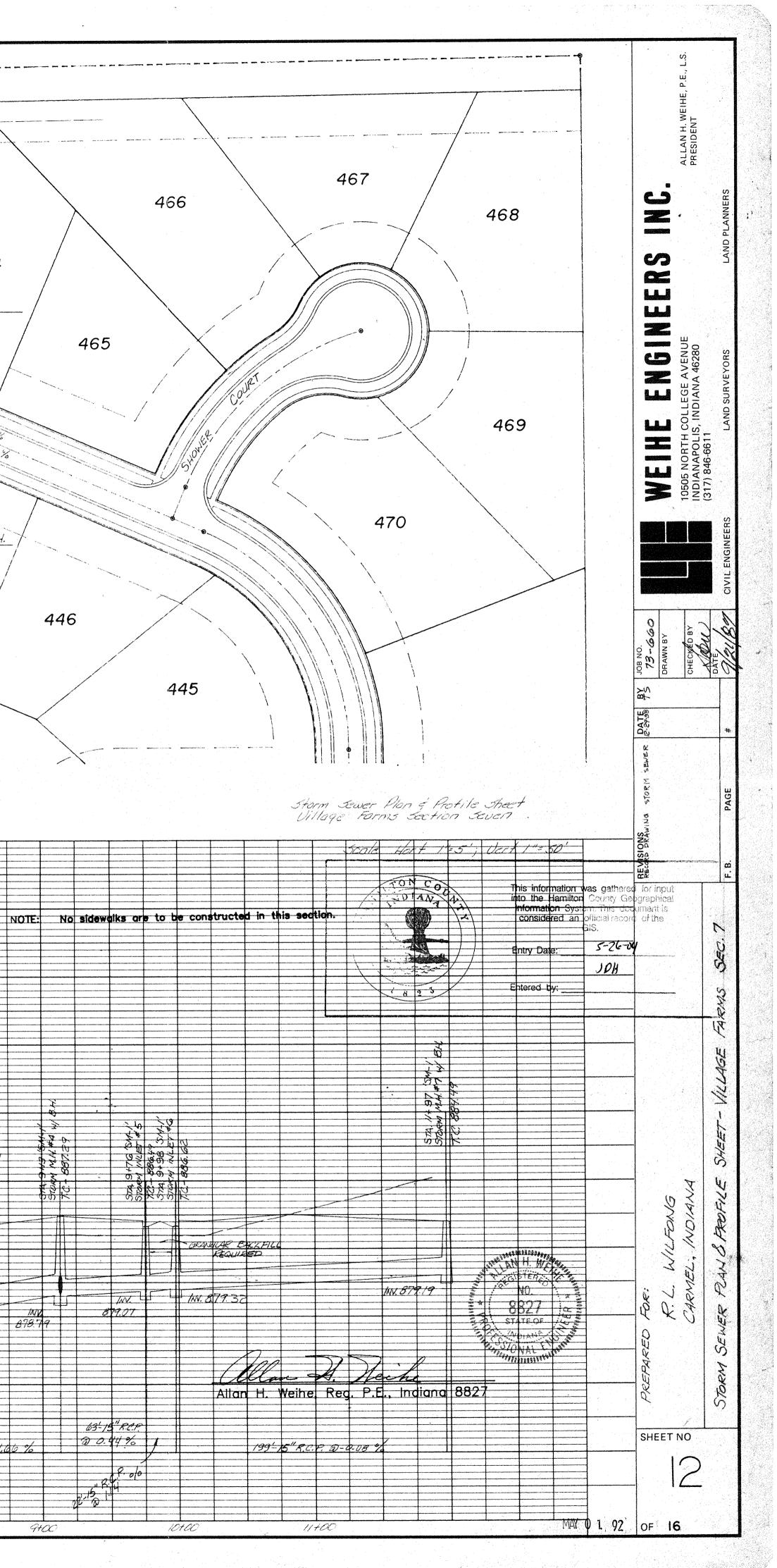
5+00

6400

This copy printed from the Digital Archive of the Hamilton County Surveyor's Office; One Hamilton Co. Square, Ste. 188, Noblesville, In 46060

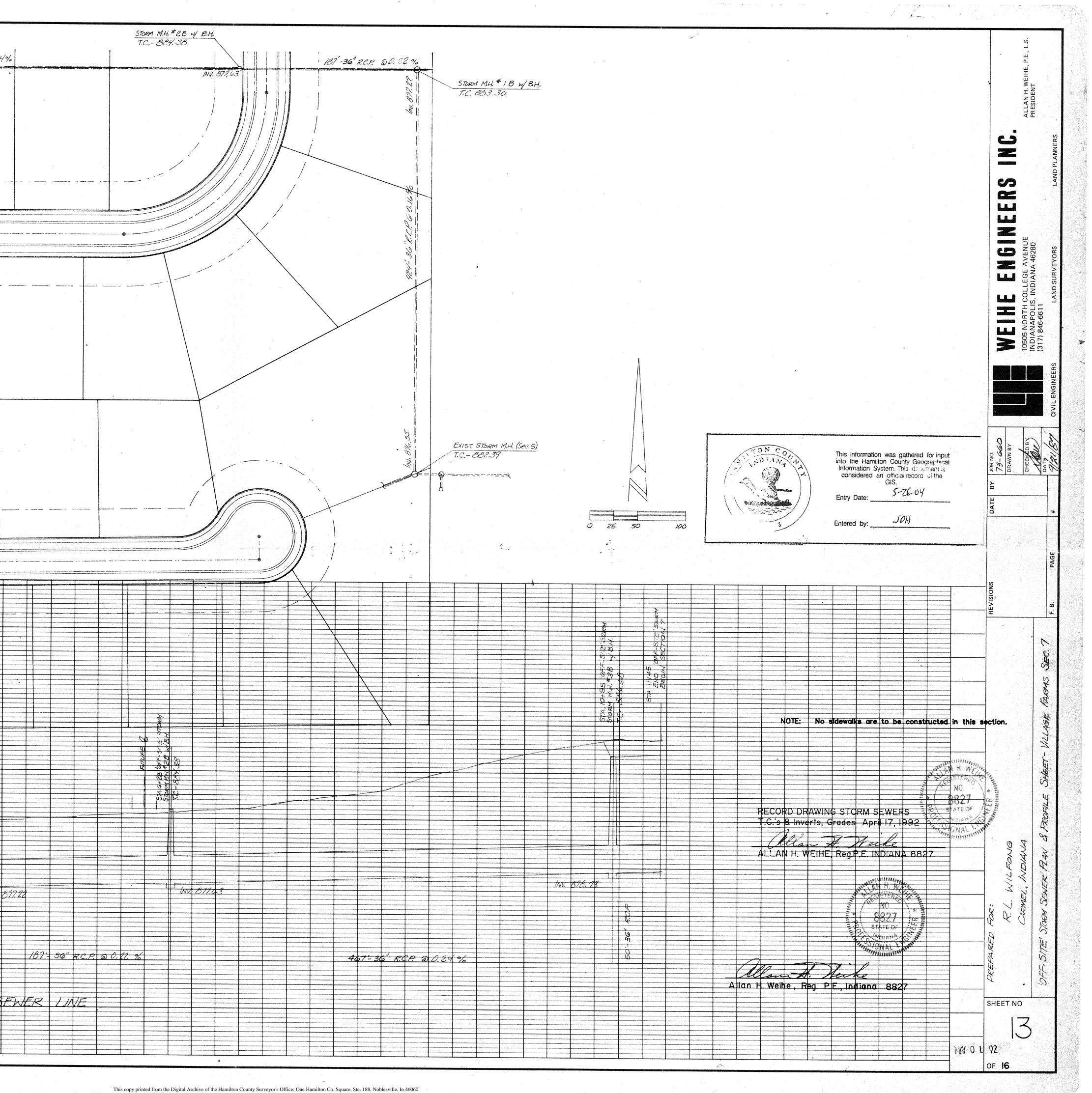
8+00

9+00



										M	5	0-36" R.	2.e.,	STO T.C	гм М.Н. - <i>886.</i>	#3B +	/ <i>B.H</i> .	1				
					<u>.</u>		+ APPF	OFF SITE	TE'STORM TORM			and the second second	IV. 878,					4	67-36"	R.C.P.	D 0.2	49
						STAENT	GIN		-									in the same of the				
		•			•					• •.	and the second se						 en elasta 					
									• / // •	*												
	n menon management av se and a																					n, huddanoor A. Sayattanoor Marina an A. Sayattanoor A. Sayattanoor A.
								/	/	٥							, , ,			-		
;						•	/			Kr			-									
	n and a second				8 				•								,	· · · · · · · · · · · · · · · · · · ·				
	Relativitation and a strategic language of the strategic language of	۰.			, 7		х - ^с							••		~		1-	•			
	Anno Anno an																		Ì			
		a 1. – John J. 1. – John J. 1. – John J. Jacobson, J. 1. – John J. Jacobson, J. J.			an an a sa						•											
										v											•	
															· · · · · · · · · · · · · · · · · · ·			· · · · · · · · · · · · · · · · · · ·				
											~											
			5/76 STORM	Set :													/	/		Siberry Com		
	890			ria -																STA. 44-25 25-377		
£r ≥ .	885		10 40 40	2005 2005 2005 2005 2005 2005 2005 2005																SCARE A		
	880																				1.1	
	875				INV.	376.5	\$														J INV.	Ø,
										424	- 36"	R.C.P.		16 %							<u> </u>	
N70865	,								F)							" OF T		7 <u>E</u>	<i>S</i> 77	DRM	1 [#] \$	1
INDY BULE, INC. N70					5										· · · · · · · · · · · · · · · · · · ·			5	· · · · · · · · · · · · · · · · · · ·	· · · · · · · · · · · · · · · · · · ·		

•



S. P. Saller

				·							46	8					46	69
													/ -					
							1	1	r		•	/					. \	/
		0 25	50	100	,				4	67						dar total		
	,					•					, 46 [:] 6							
														T.C 80	<u>1 WLET</u> 187.79 65	. #17		
	÷					r					•				/			100 - 100 -
895	- 685739 687, 29 685739				-	5721. 1+ B2 (511-4) 570RM NULET # 15 771 _ 1908 15	57412427 (SM-4) STA12427 (SM-4) STORM AN ET # 16	1 1 1 1 1 1 1 1 1 1 1 1 1 1 1 1 1 1 1				H.B.M. W. W. W. B.H.	7.2- 336.69	ENO OF SIZE'STORM	EQUINTION: 11-45 (0-5-3/7E' STORY) = 0400 (04070W 7) SM-6			
890	572 572 77C - 8					574 578	STA.											
885							1986		67.4NUL 17.200 18.95	4R BAC HRED	<i><i><i>RFILL</i></i></i>							
880		873.79	12" R.C.F.	2 2 1.0		AV. 0.85	26. P.				S							
	SW-C MBH				5.W. 2'		,2+14S,	3 W B H.					- 2-WS - 2-WS - HW	1767 69880	50	9'- 36" ('0F,	R.C.P.	31 1 10 (1 570 A
910	574.0400 SM- 570.0400 SM- 570.41.1.7.51				574 / F 62 5M 570 EM / N.H. #6 7.C. + 695 27		574. 2433	72 000 84- *9					STA. 34 Star	1-2-1				
£85														GRI	NULAR ICKFTLL QUIRE			
320																		
8125		876.39 162-42",	, , , , , , , , , , , , , , ,		16.87	71'- 42" D-0.	P.C.P 8%		2.816.4 149'-			0.42			4. 817.2			42"

